

# **CODE THE STREETS**

Lilian Leermakers

City of Amsterdam
1 december 2022





# Transitions ask for a new role of the city

- Digitalization: how to manage the public space in a digital age?
- Climate change: how do we make sure we live in harmony with the environment and create a liveable and sustainable city?
- Connected city: how can we create a 'social' city where people like to live, meet and feel connected with each other?





#### Why Code the Streets?

- Digitalization offers opportunities and can help in managing public space & mobility better
- Therefore, we explore the potential of new digital tools and concepts, like 'code the streets'
- Code the streets: policy via coded streets/curbs for (desired) use of the public space
- Current use of UVAR: zero emission zones, restriction zones heavy traffic, ..

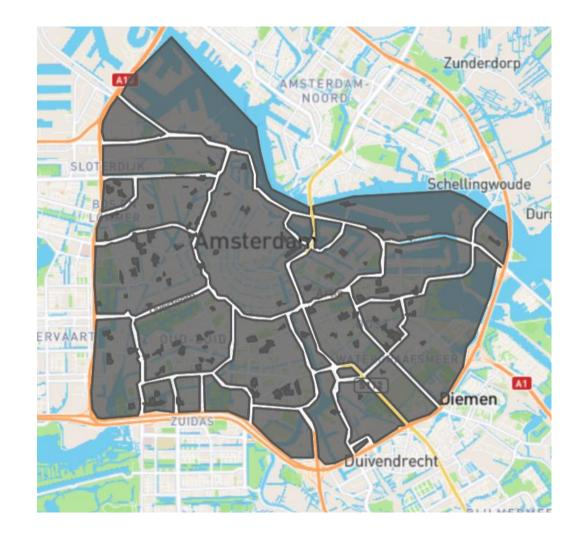




### Code the Streets (EIT project, 2021)

Develop a 'way of working' to communicate information on desired use of the public space to service providers

- Integrate societal values in (navigation) software of service providers
- Nudge/incentivize people to use the more 'social' route
- And stimulate different behaviour by users/citizens









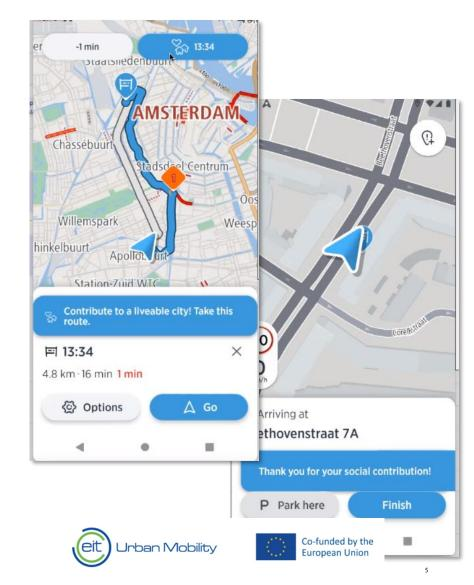
# Code the Streets (EIT project, 2021)

Both pre-trip (TomTom) and on-trip (Mercedes-Benz)





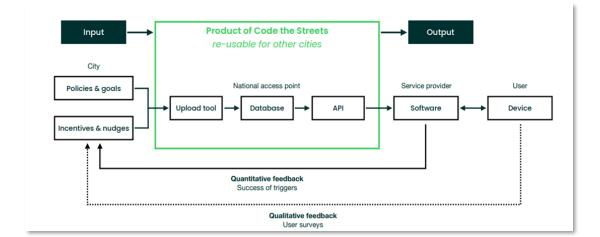






#### Results Code the Streets (EIT project, 2021)

- Provided the basis for a tool / mechanism for cities to be able to influence the use of the public space and the mobility system in line with the city's values
- An API for communication to service providers, including documentation on its implementation
- First insights in how willing people are to receive digital information on desired use of public space
- A handbook for scaling up to other (European) cities
- Showcasing and starting the discussion on the opportunities for cities to digitally influence the use of their public space











#### What's next? ISA speed pedelecs & e-bikes (2022, 2023)

**Current Situation:** Technology is allowing bikes to go faster and faster. This results in unsafe bike lanes /paths



**Test:** Can Intelligent Speed Adaptation (ISA) help in improving safety on the bike lanes?

Intelligent Speed Adaptation
"ISA is a system which informs, warns and discourages the driver to exceed the statutory local speed limit".

(European Commission - Mobility & Transport Road Safety)



#### **Future vision**

- Dynamically change and communicate different rules or desired behaviours to the various modalities and users of the public space
- Information on policies and (desired) use of public space publicly available in European standards for service providers, mobility providers, logistic operators, etc.
- Structural solution for communication from city to service providers via national access points (this avoids many one-to-one collaborations)
- Let's create liveable cities together!

Voetnoot 8



# **City of Amsterdam**



# Thank you

www.amsterdam.nl/smartmobility